Climate Resilient Land Use & Housing Policies

Thursday, September 2, 2021 2:00 – 3:30 pm



Thank You for Joining!

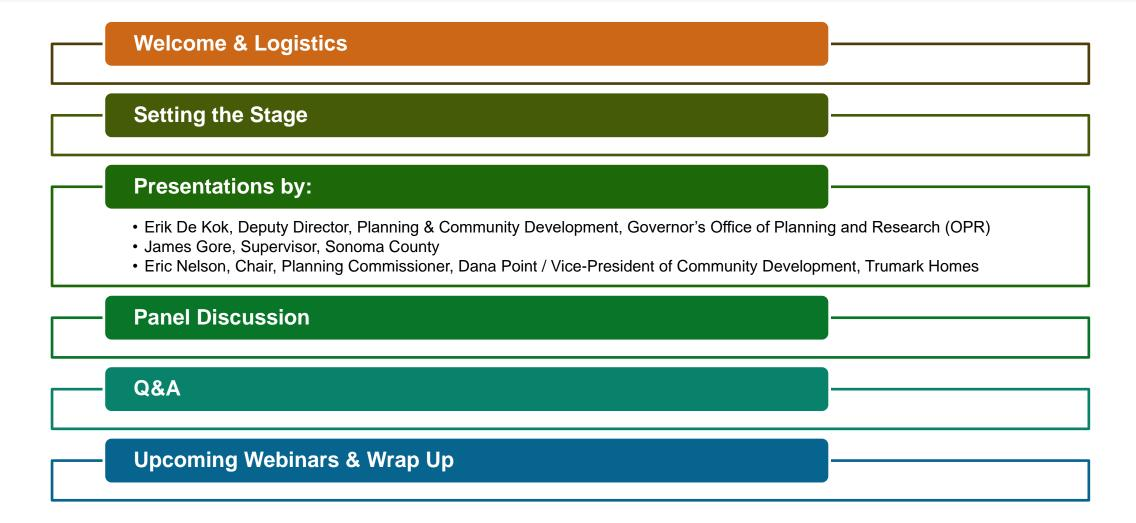
Webinar Host & Moderator

Karalee Browne
Assistant Executive Director
Institute for Local Government





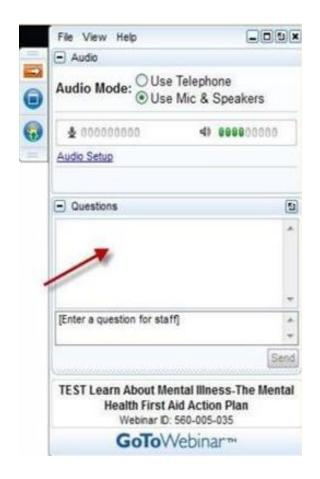
Today's Agenda





How to Ask a Question During the Webinar

- All webinar participants will be on MUTE during the entire call.
- Please TYPE any questions into the question box at any time during the webinar.
- The moderator will read your questions during the question period at the end of the webinar.





Non-Profit, Non-Partisan & Here to Help

ILG is the non-profit training and education affiliate of...







We provide practical and easy-to-use resources so local agencies can effectively implement policies on the ground.



ILG's Programs & Services

Program Areas

Leadership & Governance

Civics Education & Workforce

Public Engagement

Sustainable Communities



Services

Education & Training

Technical Assistance

Capacity Building

Convening

Our mission is to help local government leaders navigate complexity, increase capacity & build trust in their communities



Setting the Stage

Ongoing through June 2023

Statewide Housing Technical Assistance Program

Statewide and Regional TA

Planning Commissioner Handbook

Trainings

Local Leader Trainings



Today's Presenters

Erik De KokDeputy Director
OPR



James Gore
Supervisor
County of Sonoma



Eric Nelson
Planning
Commissioner
City of Dana Point



Climate-Resilient Land Use & Housing Policy

Institute for Local Government Webinar

September 2, 2021

Presented by:

Erik de Kok, AICP
Deputy Director, Planning & Community Development
Governor's Office of Planning & Research (OPR)



Towards a More Livable and Resilient California

Climate Change, Pandemic, and Related Crises

- Growing and compounding hazards and risks, especially in frontline communities who are most vulnerable
- We can no longer plan and build as if disasters and their impact will always be generally the same. We need to adapt and become more resilient.

Housing Crisis:

- We need to build a lot more of it
- Diverse populations and changing needs
- Growing conversations about where and how to add more housing in a constrained and less-predictable future
- Regulatory streamlining and funding mechanisms making it easier to build housing
- We still have work to do at every level of government, and across sectors

Towards a More Livable and Resilient California

Transforming how we grow and manage change

- Balance a complex array of issues and community needs
- Prioritize needs of most vulnerable populations
- Increase community capacity to respond and recover when disaster strikes
- Recognize that growth patterns of the past have created liabilities, no longer sustainable

Not just about good planning – We really need effective implementation

- Political will to follow through
- Partnership and cooperation across jurisdictional lines and sectors
- Adequate resources for planning, building, maintaining, monitoring, updating, etc.
- Flexibility: things are changing fast, keep an open mind

State Planning Priorities (Gov Code 65041.1)

The state planning priorities, which are intended to promote **equity**, strengthen the **economy**, protect the **environment**, and promote **public health and safety** in the state, including in **urban**, **suburban**, **and rural communities**, shall be as follows:

- 1. Make it easier to do infill development in already-developed areas
- 2. Protect and conserve our natural and working lands
- 3. Encourage efficient development patterns outside of infill areas that minimize ongoing costs to taxpayers


General Plan Elements

Required Elements

- **►**Land Use
- **≻**Circulation
- **→** Housing
- **≻**Conservation
- ➤Open Space
- **≻**Noise
- **≻**Safety
- ➤ Air Quality*
- **Environmental Justice***

Topical Considerations

- Climate Change
- > Public Health
- **Equity**
- Resilience
- Economic Development
- Community Engagement
- > Implementation



Safety Element: New Requirements and Incentives

- SB 1241 (2012) new wildfire requirements
- SB 379 (2015) and SB 1035 (2018) climate vulnerability assessment, adaptation strategies, update every 8 years
- AB 747 (2019) and SB 99 (2019) evacuation routes

 AB 2140 (2006) – post-disaster funding incentive eligibility IF a local agency adopts a local hazard mitigation plan by reference into safety element

General Plan Guidelines and Technical Advisories

2017 General Plan Guidelines

- Chapter 4 (Required Elements Safety Element)
- Chapter 5 (Equitable and Resilient Communities)
- Chapter 8 (Climate Change)
- SB 1000 Guidance (June 2020) supersedes EJ section in 2017 GP Guidelines
- Fire Hazard Planning Technical Advisory Update (Nov 2020 Draft, Final Draft TBD)
- Evacuation Routes Technical Advisory (in progress, draft late 2021)

All of these documents can be viewed/downloaded from OPR's website at:

https://opr.ca.gov/planning/general-plan/guidelines.html

Adaptation Planning Resources

Adaptation Clearinghouse

(resilientca.org)

Adaptation Planning Guide

(resilientca.org/apg)

Cal-Adapt (cal-adapt.org)













Northern California Fire Siege - Sonoma County



James Gore

County Supervisor, Sonoma County CA

President, California State Association of Counties


National Association of Counties: Programs & Services Committee, Large Urban Counties Caucus, Rural Action Caucus, Resilient Counties Advisory Board

Board Member - Resilient America Roundtable



Trial by Fire, Flooding & Drought





Drought March 2014




Valley Fire September 2015



Flash Flooding December 2014



High Wind, Flooding December 2015



Early Fire Season June 2015



Wildfire September 2016

Trial by Fire, Flooding & Drought (cont'd)




Flooding January 2017



Flooding April 2017



Extreme Heat September 2017



Sonoma Complex Fires October 2017



Kincade Fire October 2019



Floods 2019

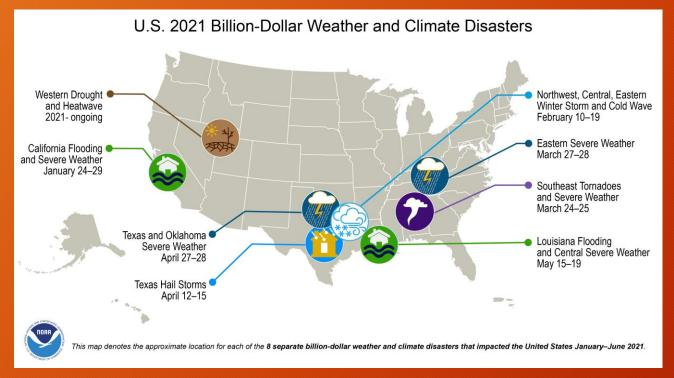


Walbridge Fire August 2020

The New Normal

The last few years have been historic, with the annual average number of billion-dollar disasters being more than double the long-term average.

The number and cost of disasters are increasing over time due to a combination of increased exposure, vulnerability, and the fact the climate change is increasing the frequency of some types of extremes that lead to costly disasters.





Sonoma Ready

Alert and Warning

- Developed new alert and warning program
- · Dedicated alert and warning staff
- Maximized system capabilities
- · Integrated bilingual messaging
- Expanded public outreach
- Multi-jurisdiction alert and warning committee
- Increased subscribers
- Expanded fire watch camera network
- Continual assessment and improvement



Vegetation Management

- Roadways and Tree Removal
- Public/Private Land Resources
- Fuel Breaks and Prescribed Burns; geospatial data
- Expanded fuels reduction
- · Landscape Resiliency Campaign
- Hazardous Vegetative Fuels Inspections



Community Preparedness

- Dedicated Community Preparedness Staff
- Community Outreach Plan
- Access & Functional Needs Committee
- Community Preparedness Events
- Disaster Preparedness Fair
- Community Evacuation Planning



Sonoma Ready (cont'd)



Emergency Management/EOC

- After Action Reports
- Realigned Organization
- 24/7 Duty Officer
- MOU Social Services Mutual Aid
- Shelter Council
- Animal Disaster Response Plan
- · Increased Red Flag fire staffing
- Information Sharing Software



FEMA BRIC Grant Award

- President Biden announced \$37m FEMA BRIC Grant
- \$13m PG&E funds local match
- Vegetation Management
- Fire fuel reduction
- Shaded fuel breaks and green belts
- Wildland Inward protective buffers



Hazard Mitigation Grant Submissions

- Natural Resources Planning and Restoration \$10m
- Early Detection and Warning \$7.9m
- Flood Elevation \$1.8m
- Road Improvements and Seismic Retrofits \$3.1m
- Backup Power \$1.2m
- Home Hardening and Defensible Space \$6.7m
- Mitigation Planning \$150k

New Sonoma County government office will focus on wildfire recovery, resiliency

Think Global... **Act Local**

County leaders launch drought-awareness campaign

New electric car for less than \$10,000? Sonoma County makes it happen



Sonoma County's Journey on the Roadmap to Resilience KAREN CLEMMER (ACES CONNECTION STAFF) ● 7/12/18 @ 10:11 AM

> Sonoma County preparing for critical climate changes



noma County Board of Supervisors, James Gore, conducts a ceremony to hono ing the October wildfires in front of the supervisors chamber in Santa Rosa on

James Gore, new chairman of Sonoma County

Board of Supervisors, says fire recovery demands

'shock and awe progress'

New report credits Sonoma Clean Power with reducing greenhouse gas emissions



Realizing a Potent Vision for Community-Scale Climate Action

What is the Climate Resilience Team? An internationally recognized public private coalition a

Knowledge and Sonoma County climate change initiatives

1. Failure to honored by White House





below 1990 levels in both 2015 and 2016, due in large part to the rollout of Sonoma Clean Power and its greater reliance on cleaner sources of electricity.

Sonoma County greenhouse gas emissions



A SONOMA COUNTY PROGRAM

ARBON FREE

DEVELOPING RESILIENCY FOR DROUGHTS & FLOODS: FORECAST-INFORMED RESERVOIR OPERATIONS

forecasting promise









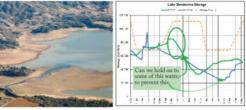
Jeff Okrepkie is organizing his Espresso Court neighbors in Coffey Pa

devastating Tubbs Fire. (JOHN BURGESS/ PD)

Sonoma County superv

government office to he

year's devastating wildfi



BACKGROUND Lake Mendocino, located on the East Fork of the Russian River, in Mendocino County, California has a total storage capacity of 122,500 acre-feet. Lake Mendocino was created by Coyote Valley Dam (CVD), which was constructed in 1958 for flood control, and provides water supply, recreation and stream flow. The US Army Corps of Engineers (Corps) owns the project and makes flood control releases in accordance with the Water Control Manual. Sonoma County Water Agency (SCWA) is the local partner and controls releases when levels are in the water supply pool.



and reduce greenhouse gas emis the Obama administration as a le

Wednesday's announcement hig nation's first local government as



Local, Renewable, Ours.



Eric Nelson


Vice President of Community Development, Trumark Homes

Chair, Dana Point Planning Commission

CLIMATE RESILIENT LAND USE AND HOUSING POLICY






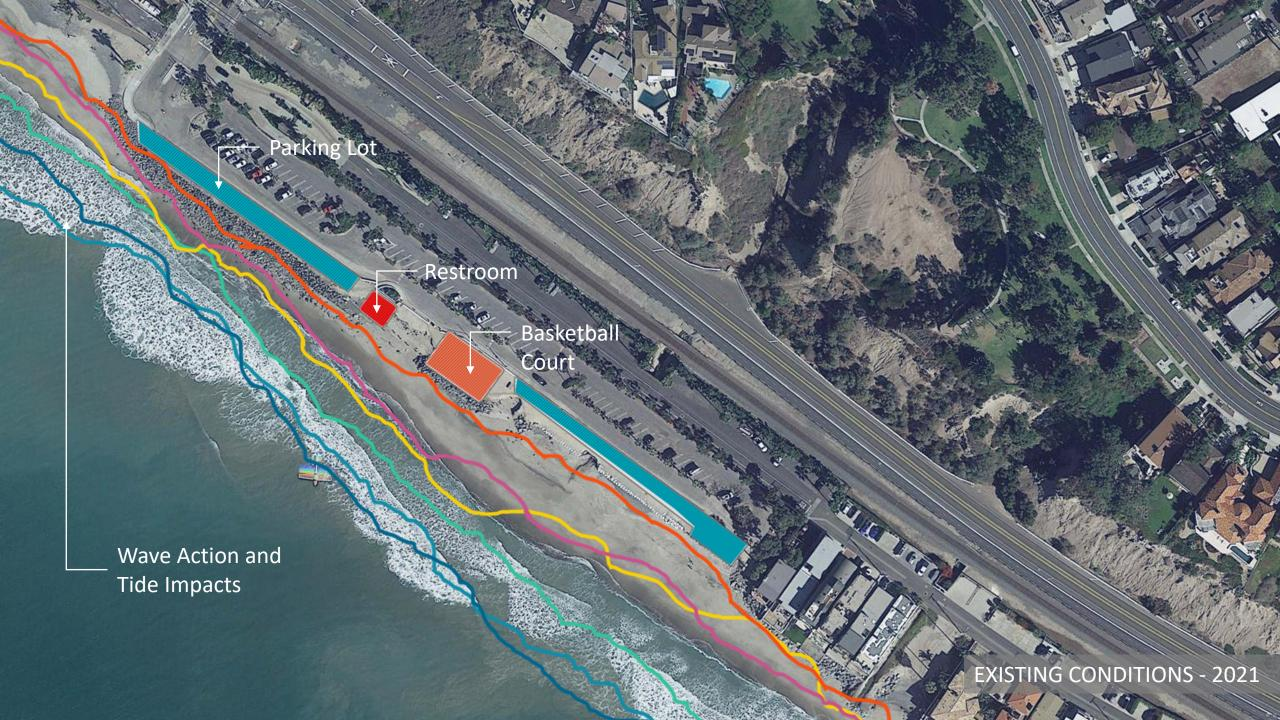




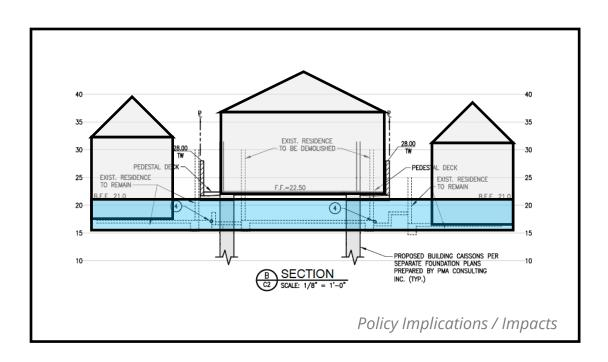












→ Building Pad on Caissons

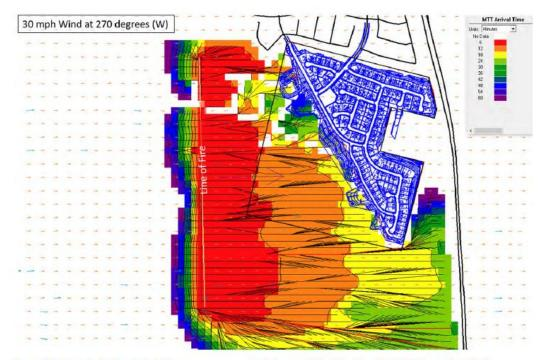
→ Break Away Wall Panels (Garage) LOT 71 , BLOCK 2 EXIST. RESIDENCE TO BE DEMOLISHED BEACH ROAD PROP. RESIDENCE PROP. GARAGE BREAKAN WALL/PANE F.F.-22.50 (O) PROPOSED BUILDING CASSIONS PER SEPARATE FOUNDATION PLANS PREPARED BY PINA CONSULTING INC. (TYP.)



RED STAR FIRE 2007 ACRES 209 GOLID FIRE 2018 HIGHWAY FIRE 2015 ACRES 1,049 FREEWAY COMPLEX FIRE 2008 Fire History

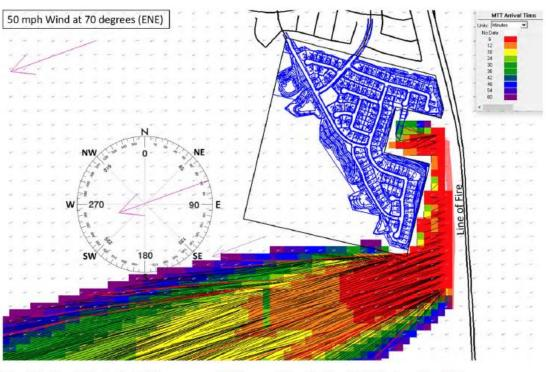
THINGS TO CONSIDER

- Location
- Fire Hazard Levels
- Topography
- Weather
- Vegetation
- Surrounding Property
- Transmission Lines
- Fire History
- Access



Line of Fire from the West - Arrival Time

Red Lines are Major Fire Travel Path/Black are Minor Path



Line of Fire from the East - Arrival Time

Red Lines are Major Fire Travel Path/Black are Minor Path

FIRE BEHAVIOR MODELING



RESILIANCE **POLICIES**

huffer development from

- Fire Resistive Building Codes
- Encourage Development Of Open-space Lots And Recreation Trails, Creating Fuel Breaks
- Subdivision Design Standards
- Slope / Hillside Grading Restrictions
- Increased Building Separation
- **Heat Deflection Walls**
- Emergency Response Planning
- **Evacuation Planning**
- Fuel Modification Zones
- **Building Height Limitations**
- Transmission Lines
- **Vegetation Management**

An overview of community tools for land use planning from the Community Planning Assistance for Wildfire. View the full infographic here: http://planningforwildfire.org/wp-content/uploads/2018/09/CPAW Firetopia 2016.pdf.

Upcoming Webinars



A FREE WEBINAR SERIES FOR LOCAL GOV'T STAFF & ELECTED OFFICIALS



ABOUT THE SERIES

California's housing crisis is growing. While local governments do not build housing units, local officials play an integral role in land use and housing decisions that set the stage for housing development.

This new series from ILG will help city and county leaders better navigate complex housing issues. Experts will tackle timely topics like land use and housing, legal regulations and parameters, and community engagement.

REGISTRATION IS FREE!

WWW.CA-ILG.ORG

Upcoming Topics

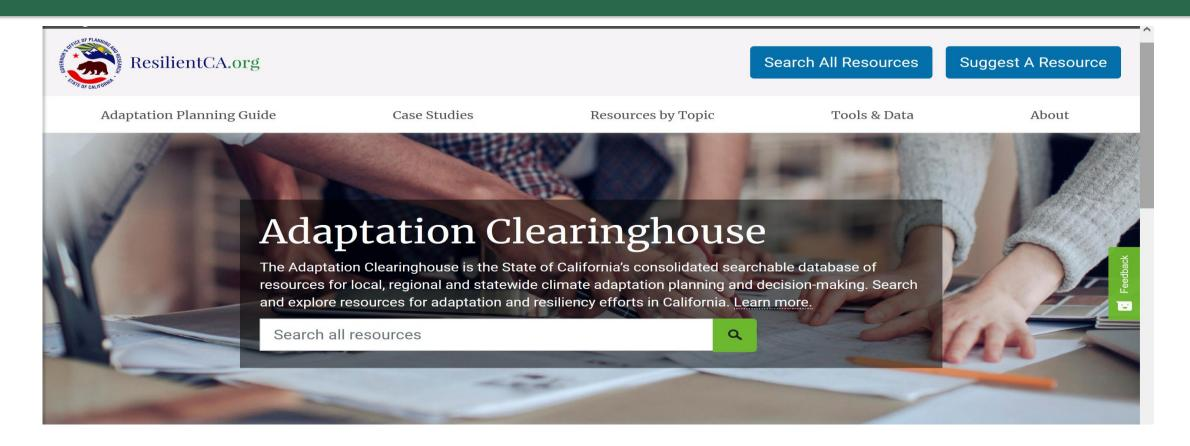
 Housing Strategies to Help Address Homelessness

 New Laws and New Money

www.ca-ilg.org/HousingWebinars



ICARP Clearinghouse



https://resilientca.org/



Stay Connected & Stay Informed



FOLLOW US ON

@InstituteForLocalGovt

@instlocgov



Sign up for our e-Newsletter

www.ca-ilg.org/stayinformed



Thank You!

Erik De Kok Deputy Director OPR



Erik.DeKok@opr.ca.gov

Eric Nelson
Planning
Commissioner
Dana Point



enelson@trumarkco.com

James Gore Supervisor County of Sonoma district4@sonomacounty.org



Karalee Browne Institute for Local Government

kbrowne@ca-ilg.org



